

WIN-WIN PARTNERSHIPS with Stormwater and Park Projects

Patrick Blandford, PE Robby Bryant, PLA

FSS

OBJECTIVES

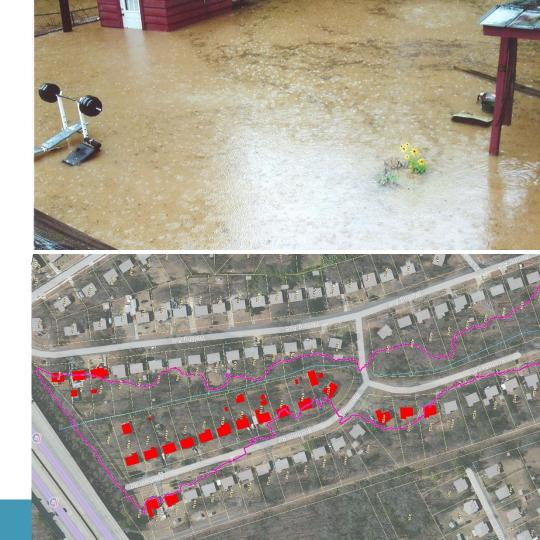
- Share Our Experience
- Highlight the Co-Benefits
- Present the Collaboration Process
- Provide Lessons Learned
- Recap the Project Outcomes



Blenhein SDIP | Charlotte, NC

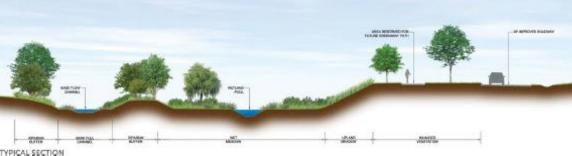
PROJECT BACKGROUND

- City of Charlotte Storm Water Services
- Impacts
 - $_{\circ}$ Structural Flooding
 - $_{\circ}~$ Overtopping Roads
- Contributing Issues
 - $_{\circ}~$ I-85 Culvert Capacity
 - Upstream Development
- Studied Previously Twice Before

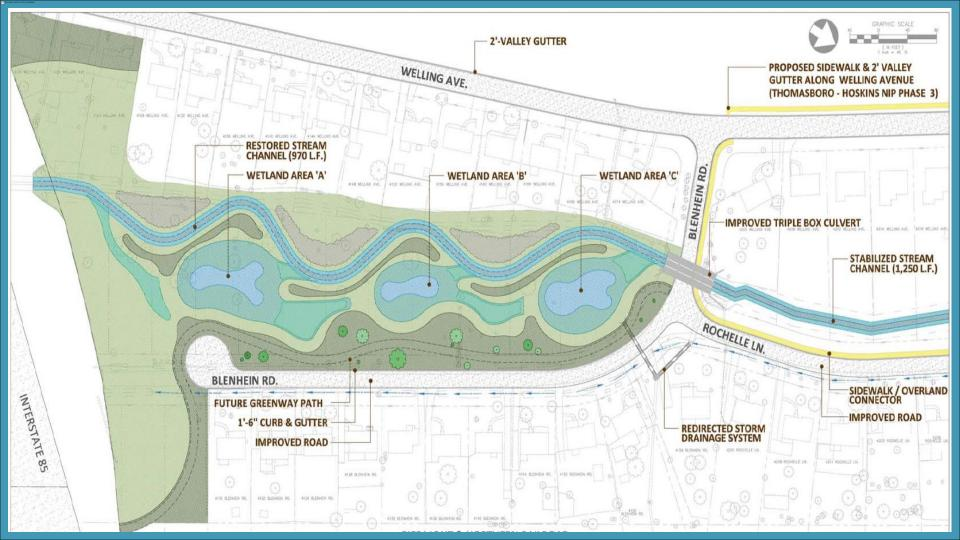


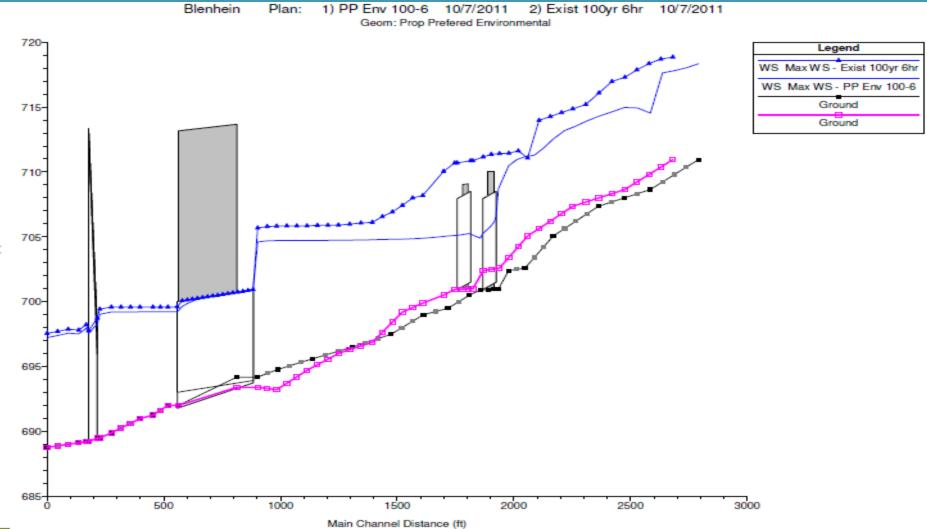
CONCEPTUAL PLANNING

- Three Concepts Presented to Stakeholders
 - $_{\circ}$ Environmental
 - $_{\circ}$ Recreational
 - $_{\circ}~$ Low Impact
- Key Input
 - $_{\circ}~$ Limit Site Interaction
 - $_{\circ}~$ Provide Wild Appearance










Elevation (ft)

PROJECT OUTCOMES

- Lessons Learned
 - Stakeholder Development was Critical

- Shared Success
 - $_{\circ}~$ Flood Risk Reduced for 19 Homes
 - Established Future Connectivity for Greenway and Carolina Thread Trail



central park | chesterfield, mo



The state of the second se



1. BOATHOUSE

- The boathouse includes concessions, boat rental, dock, and seating areas.

2. PEDESTRIAN BRIDGE

 The bridge contains a built in gazebo that takes advantage of scenic views of the lake and stream/ waterfalls that flow into the lake.

3. AMPHITHEATER

The 1500 to 2000 person amphilheader includes a covered stage with changing rooms. A concession/restroom facility is located at the northern end of the amphilheader. A diveway provides access to a handicap parking lot, lurnaround area, and service entrance. Additional parking for the amphilheader is provided by the adjacent parking decks.

4. STREETSCAPE

- A new park road with parallel parking (46 spaces), sidewalks, and plaza areas provides a streetscape edge along the westem edge of the park. The streetscape provides a transition zone between the park and the adjacent office retail development. Three plaza areas line the streetscape or key intersections along the road; the southern plaza contains a lountain, the central plaza is a veterans memorial plaza, and the northern plaza is an entry plaza to the amphilheater. All plazas contain artwork.

5. LINEAR PARK

 A lawn area adjacent to the streetscape provides space for passive recreation, informal picnics, and relaxation. A retaining wall defines the space and separates the lawn from the woodland and amphitheater below.

6. LAKE TRAIL

A trail runs along the entire perimeter of the lake providing connections between the site features.
 A spur trail connects extends form the lake trail to the adjacent riparian trail.

7. STREAM

- Recirculating stream terminating in a watertail. The stream begins as a fountain in the streetscape plaza above.

B. DRY STREAM The existing dry stream is enhanced with boulders and plantings.

9. RESTROOM

A restroom facility is added near the existing pavilion and playground.

10. PICNIC AREA

- A picnic area is located overlooking the lake and adjacent to the boathouse.

11. PAVILION

- A pavilion is located overlooking the lake and across from the YMCA.


12. SPILLWAY BRIDGE

 A pedestrian bridge is constructed over the lake spillway to create a continuous route around the lake.
























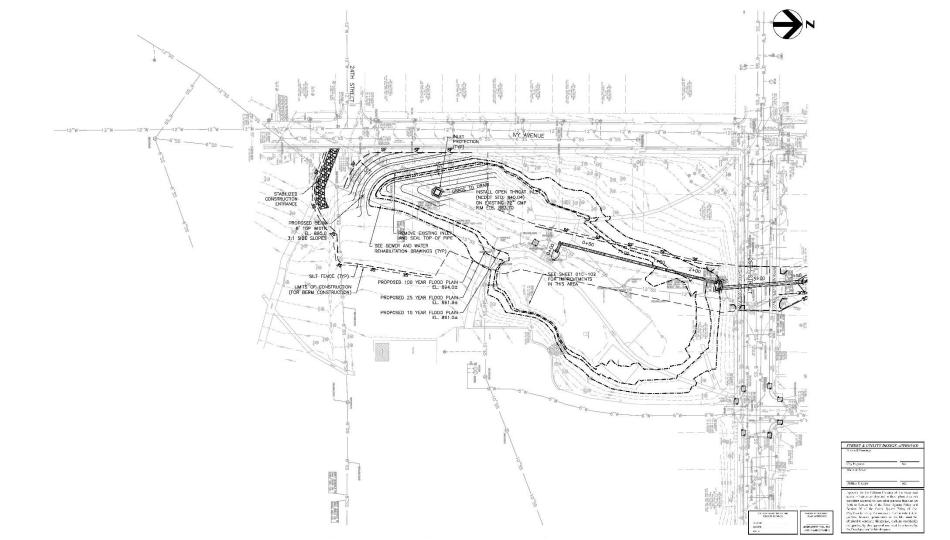


Blum Park | Winston-Salem, NC

PROJECT BACKGROUND

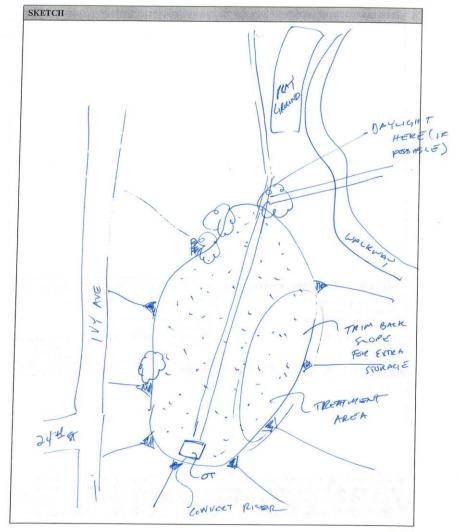
- Urban Park In Industrial Area
 - $_{\circ}$ 164 Acres
 - $_{\circ}$ Area in Need of Attention
- Drainage Control Project
 - Widespread Flooding Issues but Mainly Upstream
 - $_{\circ}~$ Compounding Downstream Impacts
 - $_{\circ}$ Pending Nutrient TMDL

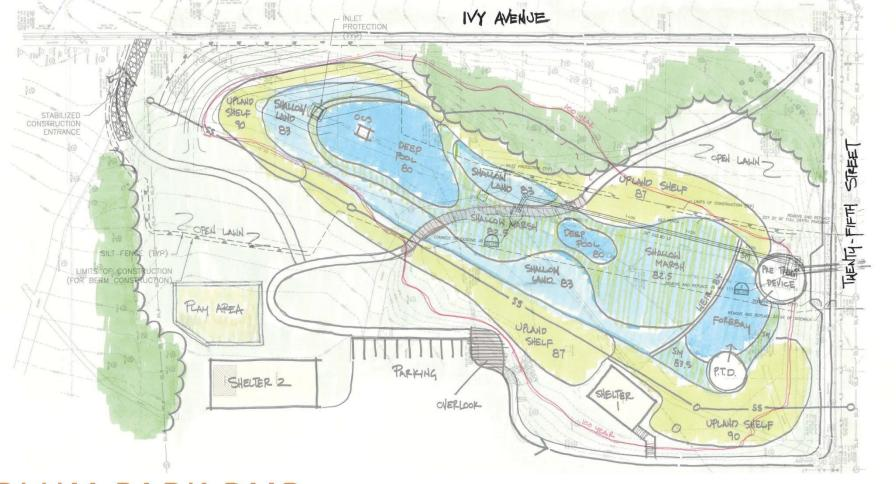




OPPORTUNITY FOR NEW DIRECTION

- BMP Retrofit Study
 - Peters Creek Master Plan Study
 - $_{\circ}$ Identified for Daylighting to Detention Facility
 - $_{\circ}~$ Site Ranked High Watershed and City to Date
 - Wetland Chosen for Nutrient/Bacteria Removal
 - \circ PTRP Influence
- Parks' Interaction
 - $_{\circ}$ Facilities Flooded too Frequently
 - Park Attracting Undesirable Action





 $\xrightarrow{}$ option 1

0

30'

BLUM PARK BMP

WINSTON-SALEM, NORTH CAROLINA











PROJECT OUTCOMES

- Lessons Learned
 - $_{\circ}~$ Floatables Incorporation and Design
 - $_{\circ}~$ Inundation "Bounce" on Vegetation
 - $_{\circ}~$ Maintenance First
 - $_{\circ}$ Detail in Construction Staging
- Successes Shared
 - $_{\circ}~$ Park Director Eager to Partner Again
 - $_{\circ}~$ Increased Aesthetics and Desirability for Use
 - $_{\circ}~$ Education and Outreach Added Value



historic fourth ward park | atlanta, ga

This is one of those rare public projects that has captured the imagination of everyone involved. The year-long design process brought residents, stormwater engineers, and landscape architects together as equals around a common tabla

Piedmont Park

City Hall East

Midtown Atlanta

Storm Drainage

Residential Development

Storm Drainage

Belline

Storm Drainage


Future Park Development













West Section H



1


al h



















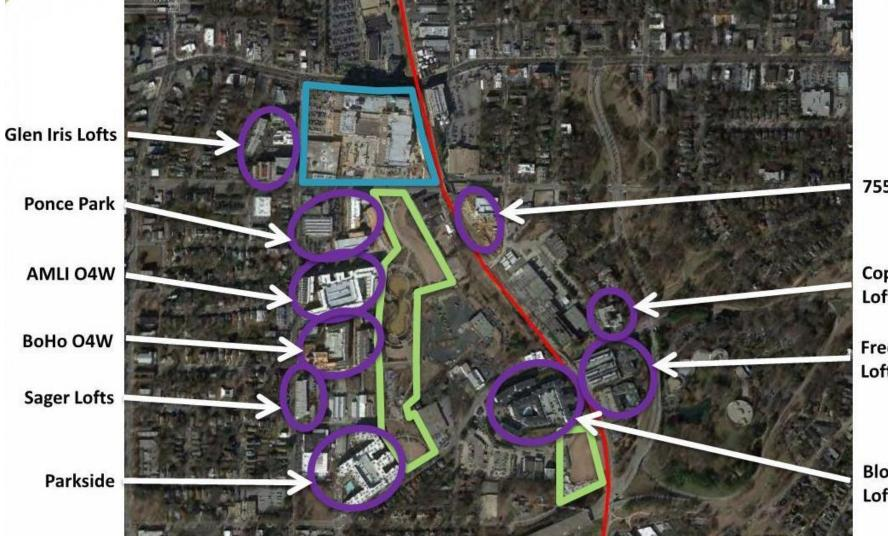












755 North

Copenhill Lofts

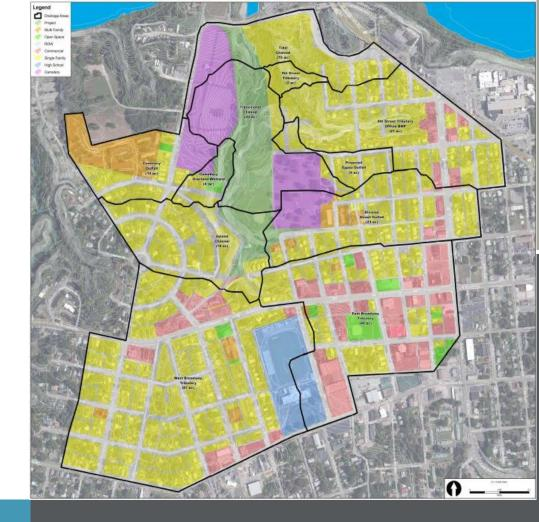
Freedom Lofts

Block Lofts

Marina BMP Park| Hopewell, VA

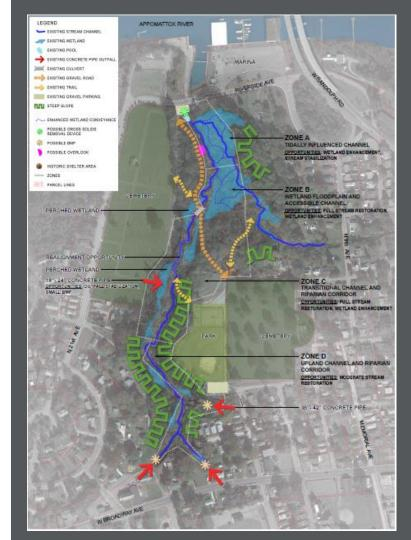
PROJECT BACKGROUND

- Chesapeake Bay TMDL (5% ,35% and 60%)
- 19 Acre Property
 - $_{\circ}~$ Forgotten Area
 - $_{\circ}~$ Mostly City Owned Property
- 296 Acre Watershed
 - $_{\circ}$ Mostly Urban
 - $_{\odot}~$ 49% Impervious
- Investments along Riverfront
 - o Marina
 - \circ Park
 - $_{\circ}$ Riverwalk



SITE ANALYSIS

- Environmental Considerations
 - $_{\circ}$ Tidal Stream
 - $_{\circ}~$ Non-tidal Stream with Wetland Floodplain
 - Transition Channel
 - $_{\circ}$ Upland Channel
 - Outfall Treatments
- Community Considerations
 - $_{\circ}~$ Greenway and Connectivity
 - $_{\circ}$ Habitat Interaction



PROJECT FEATURES



BOARDWALK

BIORETENTION BMP



STREAMBANK STABILIZATION



NATURE CENTER



WETLAND EXPANSION



PERVIOUS TRAIL HEAD PARKING



PROJECT FEATURES





REGENERATIVE STORMWATER CONVEYANCE BMP





WETLAND ENHANCEMENT



INTERPRETATION SIGN



STREAM RESTORATION

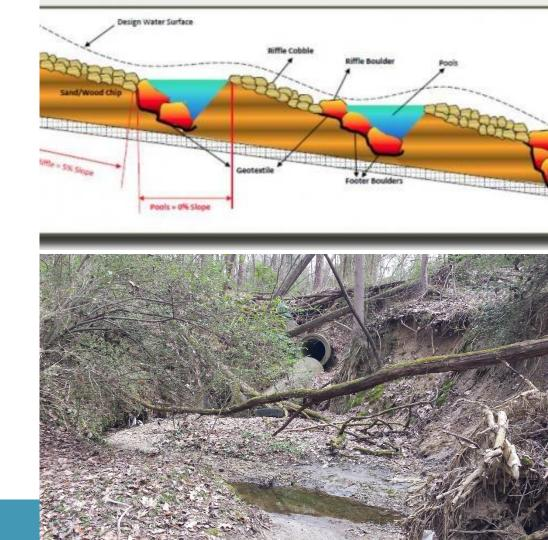


NATURE TRAIL



BAY TMDL STREAM COMPLIANCE


- Stream Restoration/Stabilization
 - o 2,364 feet
 - ∘ 50,000 loads reduction
- In-Stream/Riparian Processing
 - $_{\circ}~$ 859 lbs of TN removed
 - $_{\circ}~$ 935 lbs of TP removed
- Floodplain Reconnection Volume
 Pursued through Wetland Creation
- Regenerative Stormwater Conveyance
 - $_{\circ}~$ 72 lbs of TN removed
 - $_{\circ}~$ 10 lbs of TP removed



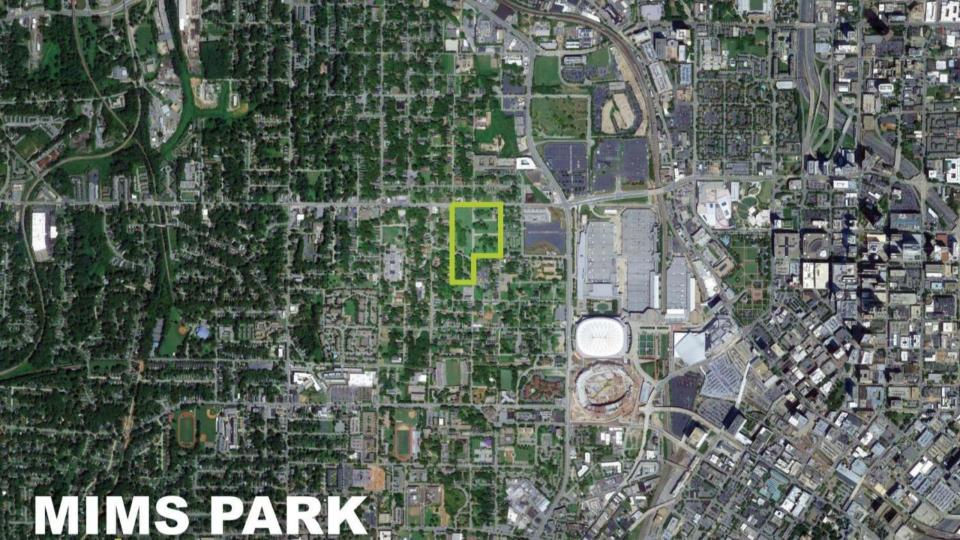
PROJECT OUTCOMES

- \$1.1 million SLAF Grant in 2015
 - $_{\odot}~$ Covers 50% of Stormwater Improvements
 - Demonstrated High Cost Effectiveness
- Sediment and Nutrient Reductions

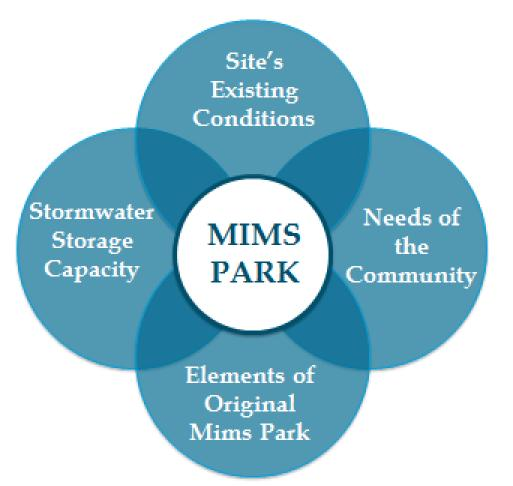
 Almost Satisfies 2025 Goals for Entire City
- Partnering with other Divisions
 Additional funding to the project
- Greenway Trail
 - Provides Desired Connectivity
 - Forms Backbone for Maintenance Route



mims park | atlanta, ga



Mims Park is Being Shaped with Four Criteria in Mind





The <u>Needs of the Community</u> have been Identified & Prioritized through Civic Engagement Activities

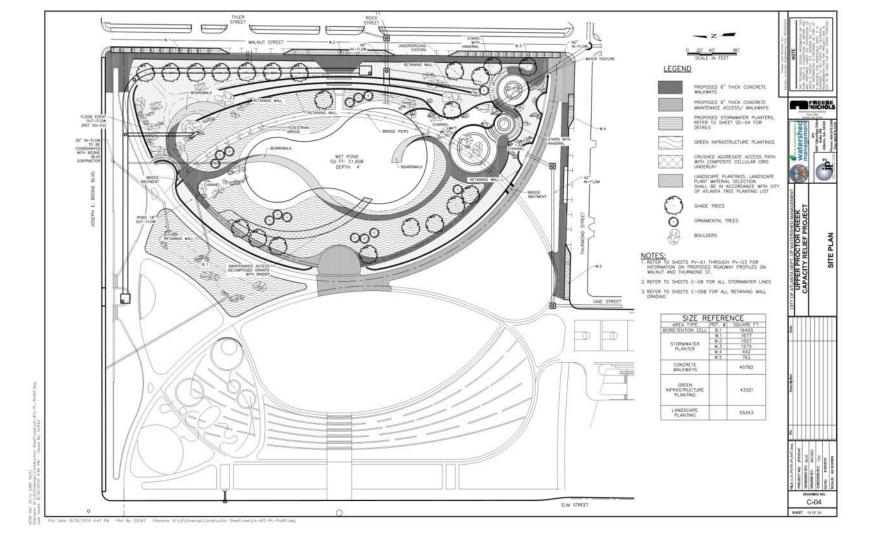
June 25, 2016 - Mims Park 'Play Day'

Recorded information from attendees through 'Dot Exercise'

- 6 boards of 107 total park images were displayed
- Each attendee was given 8 green dot stickers and 8 orange stickers
- Asked to place green dots on images of park elements one would like to see in Mims Park & orange dots on elements one would not like to see in Mims Park









Perspective Looking South



Upper Proctor Creek Sewer Relief Pond Concept - Perspective Sketch September 1, 2016







